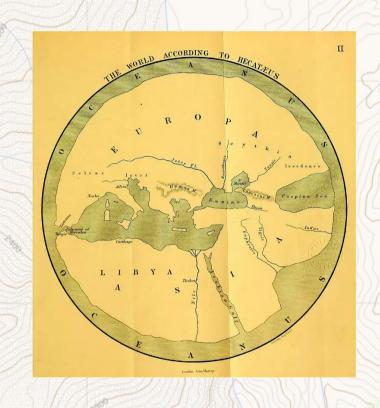

Topographical maps for all!



Anaximander of Miletus





WHY?

- Why not?
 - Maps are fun.
 - Maps are useful.
 - Maps are shareable.

(Cool and retro)

(No batteries, wide, cheap)

(Like your old school books)

I mean why bother?

In <u>Turkey</u> where <u>Miletus</u> resides mapping activities are a criminal act without a permit!

Any meaningful map (above 1/5000) had to go that permit process before even being made.

So you can buy them, can't you?

No.

Any navigationally useful map are either under military classification or stollen.

Anything else is useless.

There is an app for that...

Most of them proprietary.

Electronics and outdoors are not friends.

Entropy is an enemy.

Turkish government is after them too.

Free Culture to rescue

Something that cannot be remotely possible a decade ago is now a better solution.

With some help from many people.



OpenStreetMap




- A free database of geographical information
- Maintained by volunteers around the world.



A relic from past

- The Shuttle Radar Topography Mission(SRTM)
- Near global elevation data in 30m resolution



To create this.. Doğa Koruma Alanı İzohips 20m Aladağlar Milli Parkı Güneybatı Ölçek - Scale 1 : 25000 Münhaniler 20 Metre aralıkla

Aims...

- Correctly scaled
 - 1/25.000, 1/50.000, 1/100.000
- Topographically accurate
 - 10/50 meters or 20/100 meters
- Multiple relevant coordinate systems
 - WGS84/UTM WGS84 MGRS
- Navigationally usefull
 - OSM supplied usefull features such as paths, shelters, passages etc.
- Current
 - As updated as it can be depending on major changes of OSM data.

Contribute to OSM





- Over 1 milion building mapped in less then 72h
- Over 4000 volunteers
- 100.000 Building mapped as damaged

Lets make our own!

- Site stays behind TOR hidden service for security.
- Anybody wants to host this project or expand it to other places are welcome!

